

Request for Floodplain Analysis and Regulatory Assessment

(No Fee Is Required For This Assessment)

This is Not an Application for a Permit

Individual citizens should use this form for floodplain information requests such as:

- Flood Insurance determinations required by a mortgage lender
- Permit requirements for construction of a proposed structure or obstruction in a floodway (examples: fence, building, fill, excavation, pond, bridge, culvert, bank protection)
- Requirements for construction of a house or placement of a manufactured home

1.	☐ Information for a LOMA (Letter of	od Insurance Determination -Year Flood Elevation Determination (Base Flood Elevation Determination) ormation for a LOMA (Letter of Map Amendment)/LOMR (Letter of Map Revision)			
	☐ Floodway Determination ☐ Residential Structure ☐ Non-Residential Structure	☐ Existing ☐ Existing	•	□ Proposed	
	□ Addition to a Building□ Bridge or Culvert□ Other, describe	☐ Residential ☐ New	□ Non-Residential□ Replacement		
Floodplain assessments require accurate site location information that you must provide with your request. Failure to submit complete information may result in a lengthy delay.					
2.	Site Location: Section, Tow	vnshipN /	S, Range E / W;	Grant No	
	Site Address		, City_		
	County	_, Nearest Stre	am / Water Body		
3.	 Site Map / Description: The following location or map information must be submitted in order to process your request. Additional information may be requested. For all flood insurance determinations, use map type 3a (where applicable) and 3b. See examples on page 2. For sites in urban areas use map type 3a, 3b, or 3d. See examples on page 2. For sites in rural areas use map type 3b, 3c, or 3d. See examples on page 2. 				
4.	Contact Person: Name				_
	Address		_, City	, State, Zip	
	Telephone ()	_ , Fax <u>()</u>	, Ema	il	
	Signature			, Date	
Se	end completed form and suppor Indiana Department of Natural Division of Water	Resources	ion to:	Agency Use Only FARA No	

Processing may require 4 to 6 weeks.

402 West Washington St., Room W264

Indianapolis, IN 46204-2641

Contact a Division of Water Technical Services Representative if you need help completing this form.

Phone: (317) 232-4160 Toll Free: (877) 928-3755 Fax: (317) 233-4579 Email: water_inquiry@dnr.state.in.us

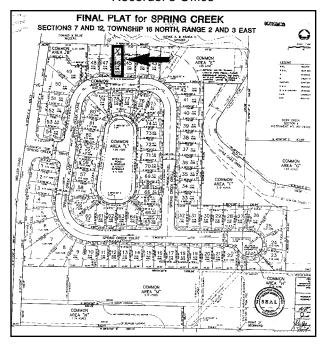
Date Stamp

Request for Floodplain Analysis and Regulatory Assessment Site Map/Description Instructions and General Guidelines

Before the Division of Water can evaluate your request, an accurate site location map must be submitted. Examples of acceptable maps are shown below. All maps must include a scale and a north arrow.

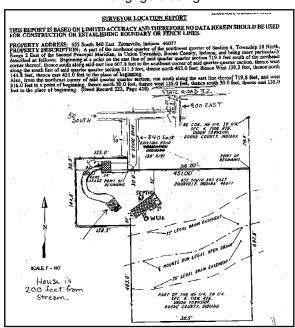
3a) Subdivision Plat with Lot # marked

This information may be obtained from the County Recorder's Office



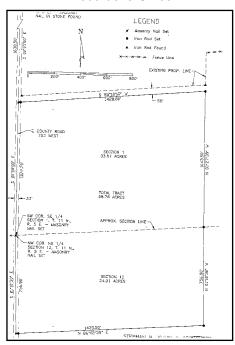
3b) Surveyor Location Report (mortgage survey) and Legal Description

This information may be filed with documents received at the mortgage closing



3c) A copy of the Property Survey

This information may be obtained from the County Recorder's Office



3d) A copy of the USGS topographical survey map with site location marked

This information may be obtained from DNR Map Sales Office Phone: (317) 232-4180

